

#### India Meteorological Department (Ministry of Earth Sciences)

#### BULLETIN NUMBER: 14 (BOB/04/2021)

TIME OF ISSUE: 1830 HOURS IST

DATED: 26.09.2021

FROM: INDIA METEOROLOGICAL DEPARTMENT (FAX NO. 24643965/24699216/24623220)

TO: CONTROL ROOM, NDM, MINISTRY OF HOME AFFAIRS (FAX.NO. 23093750) CONTROL ROOM NDMA (FAX.NO. 26701729) CABINET SECRETARIAT (FAX.NO.23012284, 23018638) PS TO HON'BLE MINISTER FOR S & T AND EARTH SCIENCES (FAX NO.23316745) SECRETARY, MOES, (FAX NO. 24629777) H.Q. (INTEGRATED DEFENCE STAFF AND CDS) (FAX NO. 23005137/23005147) DIRECTOR GENERAL, DOORDARSHAN (23385843) DIRECTOR GENERAL, AIR (23421105, 23421219) PIB MOES (FAX NO. 23389042) UNI (FAX NO. 23355841) D.G. NATIONAL DISASTER RESPONSE FORCE (NDRF) (FAX NO. 26105912, 2436 3260) DIRECTOR, PUNCTUALITY, INDIAN RAILWAYS (FAX NO. 23388503) CHIEF SECRETARY, GOVT. OF ODISHA (FAX NO. 0674 -2536660) CHIEF SECRETARY, GOVT. OF WEST BENGAL (FAX NO. 033-22144328) CHIEF SECRETARY, ANDAMAN & NICOBAR ISLANDS (FAX NO. 03192- 232656) CHIEF SECRETARY, ANDHRA PRADESH (FAX NO. 0863-2441029, 08645-246600) CHIEF SECRETARY, TELANGANA (FAX NO. 040-23453700) CHIEF SECRETARY, CHATTISGARH (FAX NO 0771-2221206) CHIEF SECRETARY, TAMIL NADU (FAX NO 044-25672304) CHIEF SECRETARY, PUDUCHERRY (FAX NO 0413-2334145) CHIEF SECRETARY, MAHARASHTRA (FAX NO 022-22028594)

#### Sub: Cyclonic Storm 'Gulab' (pronounced as Gul-Aab) over Northwest & adjoining westcentral Bay of Bengal: Cyclone warning & post landfall outlook for north Andhra Pradesh and south Odisha coasts – Red Message

The Cyclonic Storm 'Gulab' (pronounced as Gul-Aab) over northwest and adjoining westcentral Bay of Bengal moved nearly westwards with a speed of 24 kmph during last 06 hours and lay centered at 1730 hrs IST of 26<sup>th</sup> September 2021, over northwest and adjoining westcentral Bay of Bengal near Lat. 18.4°N and Long. 84.6°E, about 100 km south-southwest of Gopalpur (Odisha) & 50 km east-northeast of Kalingapatnam (Andhra Pradesh). The system is lying close to coast and the centre is about 30 km to the east of the expected landfall point.

As per the latest meteorological observations, the cloud bands have touched the coastal regions and thus the landfall process has commenced over north coastal Andhra Pradesh and adjoining south coastal Odisha. The system is likely to cross north Andhra Pradesh - south Odisha coasts between Kalingapatnam & Gopalpur, about 25 km to the north of Kalingapatnam as a Cyclonic Storm with maximum sustained wind speed of 75-85 kmph gusting to 95 kmph during next 3 hours.

The Cyclone is being monitored by Doppler Weather RADAR at Vishakhapatnam as well as by the coastal Meteorological observatories. Light to moderate rainfall in association with the inner bands of the system has commenced over south coastal Odisha and coastal Andhra Pradesh. Also a gradual & steady increase in wind speed is being recorded by the coastal stations of south Odisha, since 1230 hrs IST. At 1730 hrs IST, Puri reported a maximum wind speed of 31 kmph, followed by Gopalpur, 26 kmph.

	Date/Time(IST)	Position (Lat. <sup>0</sup> N/ long. <sup>0</sup> E)	Maximum sustained surface wind speed (Kmph)	Category of cyclonic disturbance
Ì	26.09.21/1730	18.4/84.6	75-85 gusting to 95	Cyclonic Storm
ĺ	26.09.21/2330	18.5/83.8	60-70 gusting to 80	Cyclonic Storm
	27.09.21/0530	18.6/82.5	55-65 gusting to 75	Deep Depression
ĺ	27.09.21/1130	18.7/81.4	40-50 gusting to 60	Depression

Forecast track and intensity are given in the following table:

# <u>Warnings:</u>

# (i) Rainfall

- 26<sup>th</sup> Sept.: Light to moderate rainfall at most places with heavy to very heavy falls at a few places & extremely heavy falls at isolated places very likely over south Odisha and north coastal Andhra Pradesh; heavy to very heavy falls at isolated places is also likely over Telangana and heavy falls at isolated places over north interior Odisha & Chhattisgarh.
- 27<sup>th</sup> Sept.: Light to moderate rainfall at most places with heavy to very heavy & extremely heavy falls at isolated places very likely over south Chhattisgarh, Telangana & Vidarbha; heavy to very heavy falls at isolated places over Odisha and heavy rainfall at isolated places over coastal West Bengal & North Chattisgarh.

## (ii) Wind warning

- Gale wind speed reaching 75-85 kmph gusting to 95 kmph very likely to prevail over Northwest and adjoining Westcentral Bay of Bengal till late night of today, the 26<sup>th</sup> Sept.
- Gale wind speed reaching 75-85 kmph gusting to 95 kmph from is likely to prevail along & off north Andhra Pradesh (Srikakulam, Vizianagaram, Visakhapatnam Districts) and south Odisha coasts (Ganjam, Gajapati Districts), 55-65 kmph gusting to 75 kmph along & off Khordha, Puri, Raigada & Koraput districts, 50-60 kmph gusting to 70 kmph over Navrangpur & Malkangiri districts of Odisha till mid-night. Squally wind speed reaching 40-50 kmph gusting to 60 kmph likely to prevail along & off remaining parts of Odisha & Andhra Pradesh & West Bengal coasts and also over northeast Bay of Bengal during next 12 hours.

## (iii) Sea condition

- Sea condition will be 'high' over Northwest and adjoining Westcentral Bay of Bengal and along and off Odisha, West Bengal and North Andhra Pradesh till late night / early morning of tomorrow, the 27<sup>th</sup> Sept. and improve gradually thereafter.
- Sea condition will be rough to very rough over east-central & adjoining northeast Bay of Bengal during next 12 hours.

# (iv) Storm surge warning

Tidal wave of about 0.5 m height above the astronomical tide likely to inundate low lying areas of Srikakulam, Vizianagaram, Ganjam districts during the time of landfall.

# (v) Fishermen Warning

- The fishermen are advised not to venture into northwest & adjoining westcentral Bay of Bengal and along & off Odisha, West Bengal & North Andhra Pradesh coasts till tomorrow, the 27th Sept.
- The fishermen are advised not to venture into east-central & adjoining northeast Bay of Bengal and Andaman Sea during next 12 hours.

# (vi) Post Landfall outlook for south Odisha, north Andhra Pradesh, south Chhattisgarh and adjoining Telangana

After the landfall, the system is likely to maintain the cyclonic storm intensity with slight weakening of wind speed during the subsequent 06 hours over south Odisha & adjoining north coastal Andhra Pradesh. It is likely to move west-northwestwards across

south Odisha & south Chhattisgarh and weaken gradually into a Depression during the subsequent 12 hours.

Gale wind speed reaching 60-70 kmph gusting to 80 kmph is likely to prevail over north Andhra Pradesh (Srikakulam, Vizianagaram, Visakhapatnam Districts) and south Odisha coasts (Ganjam, Gajapati Districts) from the mid-night of today till early morning of 27<sup>th</sup> Sept. Squally wind speed reaching 50-60 kmph gusting to 70 kmph likely to prevail over Khordha, Puri, Raigada & Koraput districts, 40-50 kmph gusting to 60 kmph over Navrangpur & Malkangiri districts of Odisha during the same period. Squally wind speed reaching 40-50 kmph gusting to 60 kmph likely to prevail over south interior Odisha, south Chhattisgarh & adjoining north Telangana on 27<sup>th</sup> Sept.

# (vii) EXPECTED IMPACT & ACTION SUGGESTED due to Strong winds & very Heavy/Extremely heavy Rainfall.

- Damage to thatched huts.
- Minor damage to power and communication lines due to breaking of branches and uprooting of trees.
- Major damage to Kutcha and minor damage to Pucca roads.
- Sea water inundation in low lying areas after erosion of Kutcha embankments.
- Localized Flooding of roads, inundation and water logging in low lying areas and closure of underpasses mainly in urban areas of the above region.
- Occasional reduction in visibility due to heavy rainfall.
- Disruption of traffic in cities due to water logging in roads. Possibilities of damage to vulnerable structure.
- Localized Landslides/Mudslides
- Damage to standing crops and horticulture including paddy, banana, papaya trees and orchards due to inundation and strong winds.
- It may lead to riverine flooding in some river catchments (for riverine flooding please visit Web page of CWC)

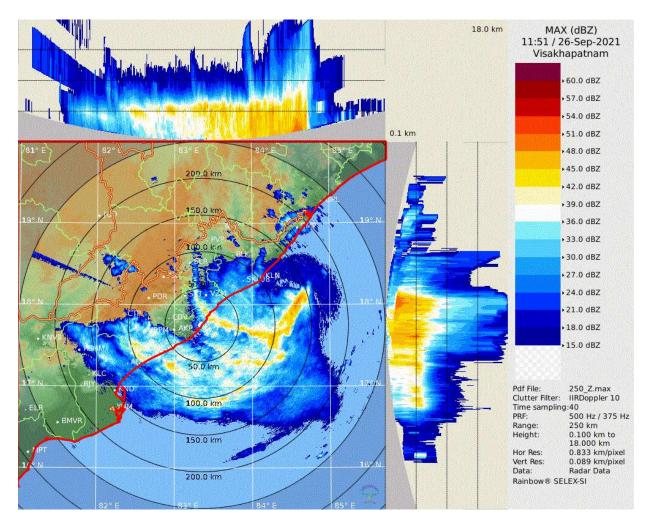
#### Action Suggested

- Complete suspension of fishing operations, onshore & off-shore activities over the above region till 27<sup>th</sup> Sept. morning.
- Stay indoors and in safe places.
- Avoid staying in vulnerable structure.
- Avoid going to areas that face the water logging problems often.
- Check for traffic congestion on your route before leaving for your destination.
- Follow any traffic advisories that are issued in this regard.
- Follow IMD warnings for updates

### (Sunitha Devi. S) Scientist F, RSMC, New Delhi

Next bulletin will be issued at 2330 hrs IST of today, the 26<sup>th</sup> September, 2021. Copy to: ACWC Kolkata/ Chennai/CWC Bhubaneswar/CWC Visakhapatnam/MC Ranchi/MC Hyderabad/MC Raipur

LEGEND: Heavy Rainfall: 64.5 to 115.5mm, Very Heavy Rainfall: 115.6 to 204.4mm, Extremely Heavy Rainfall: 204.5mm or more. Many Places: 51% to 75% of the stations, Most Places: more than 76% of total stations, Isolated Places: Less than 25% of total stations

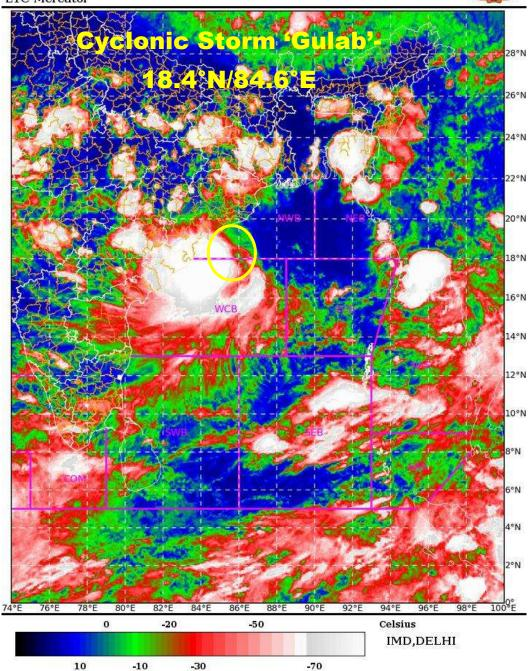


Reflectivity imagery from Doppler weather RADAR Vishakhapatnam based on 1720 IST of 26<sup>th</sup> September 2021.

SAT : INSAT-3D IMG L1C Mercator

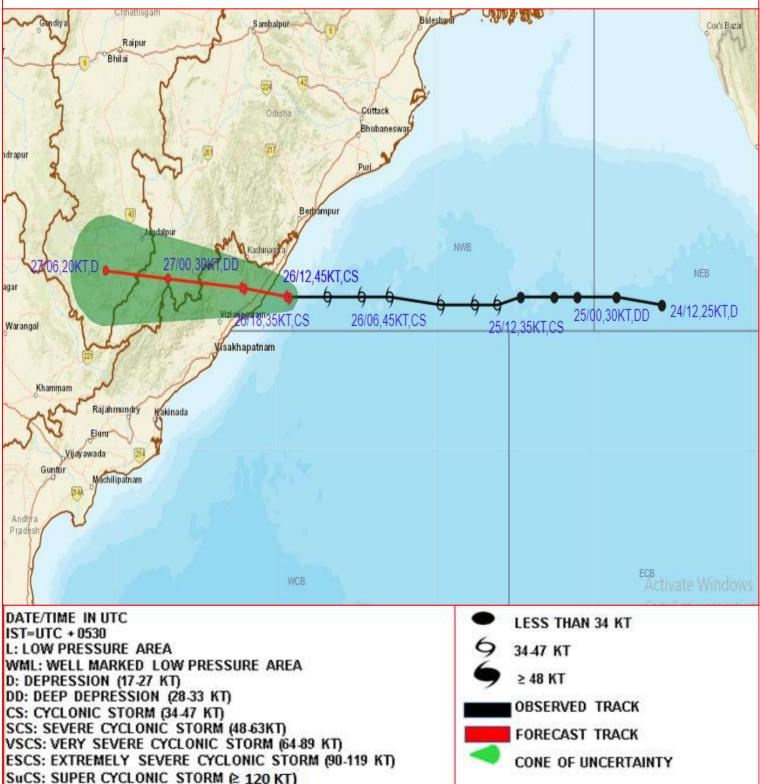
26-09-2021/(1200 to 1226) GMT IMG\_TIR1\_TEMP 10.8 um 26-09-2021/(1730 to 1756) IST



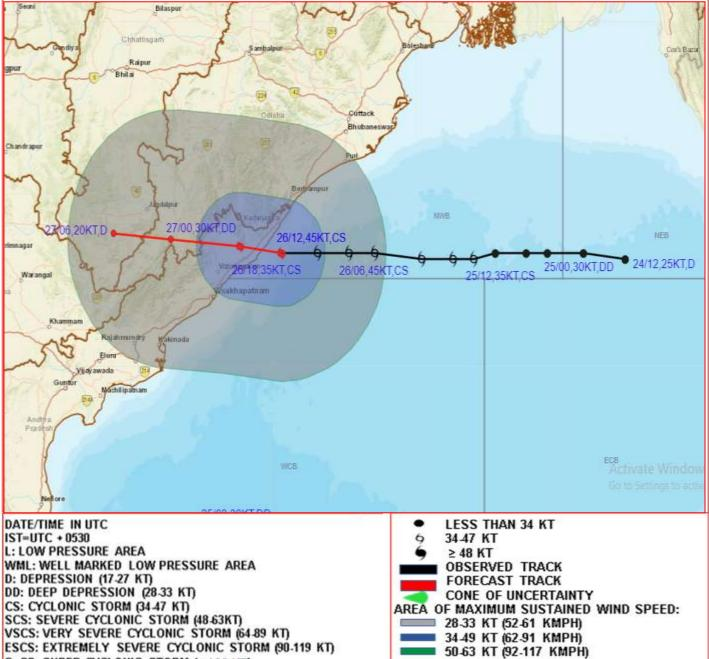




OBSERVED AND FORECAST TRACK OF CYCLONIC STORM GULAB OVER NORTHWEST AND ADJOINING WESTCENTRAL BAY OF BENGAL BASED ON 1200 UTC OF 26<sup>TH</sup> SEPTEMBER, 2021



OBSERVED AND FORECAST TRACK ALONGWITH QUADRANT WIND DISTRIBUTION OF CYCLONIC STORM GULAB OVER NORTHWEST AND ADJOINING WESTCENTRAL BAY OF BENGAL BASED ON 1200 UTC OF 26TH SEPTEMBER, 2021

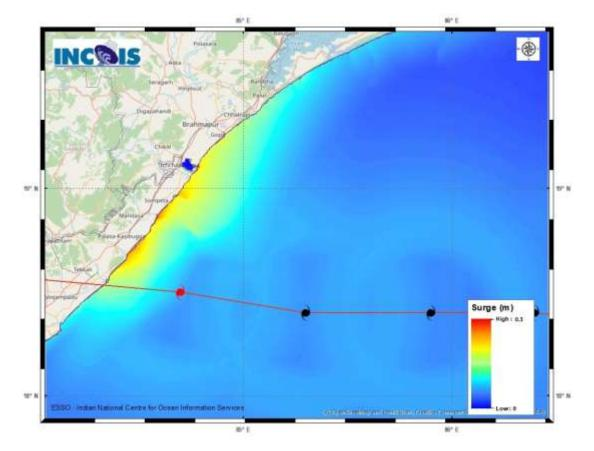


						A
SuCS:	SUPER	CYCLONIC	STORM	€ 120	KT)	

IMPACT	OVER	THE SEA	

≥ 64 KT (≥118 KMPH)

MSW (knot/kmph)	Impact	Action
28-33 (52-61)	Very rough seas	Total suspension of fishing operations
34-49 (62-91)	High to very high seas	Total suspension of fishing operations
50-63 (92-117)	Very high seas	Total suspension of fishing operations
≥ 64 (≥118)	Phenomenal	Total suspension of fishing operations



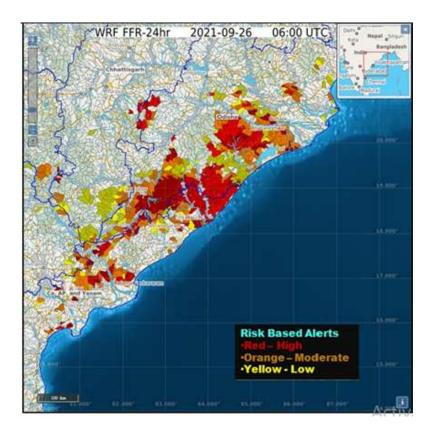
Storm surge graphics from INCOIS for the current system (BoB/04/2021)

Peak storm surge upto 0.5 m over and above the astronomical tide near Tekkali, Srikakulam, Andhra Pradesh and Ganjam District of Odisha.

# 24 hours Outlook for the Flash Flood Risk(FFR) till 1130 IST of 27.09.2021:

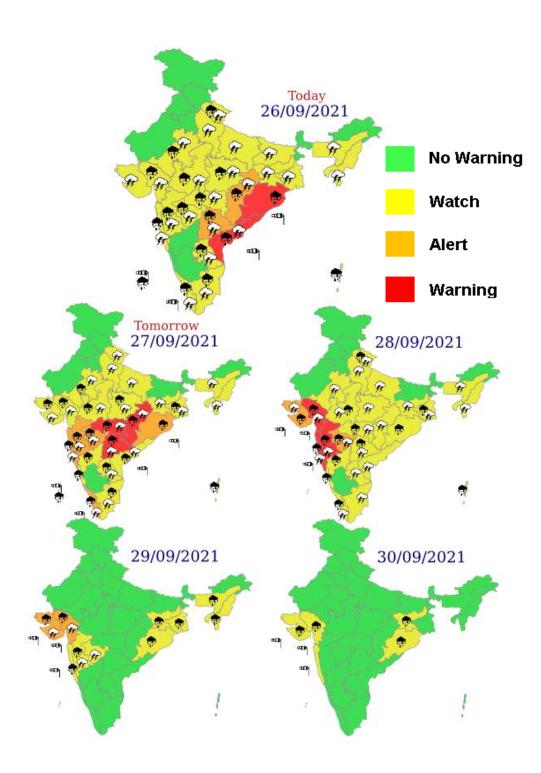
**High Risk** likely over few watersheds and neighborhoods of **North Coastal Andhra Pradesh and adjoining South Odisha & South Chhattisgarh districts** in next 24 hours.

Surface runoff/ Inundation may occur at some fully saturated soils & low-lying areas over the area as depicted in map due to the expected rainfall of Cyclonic Storm "Gulab" approaching landfall in next 24 hours.



## Flash Flood Risk (FFR)

Flash Flood Risk products of 12-hour, 24-hour and 36-hour are relative frequencies of positive flash flood threat for the entire forecast lead time interval. This is a measure of the forecast flash flood occurrence frequency and may be considered as a flash flood outlook.



# Sub-division wise heavy rainfall warning for next 5 days